



LocalMaps v2.3.2 and v3.1 Functionality Matrix

Eagle technology's LocalMaps is a powerful web-based solution for organising, viewing, querying, and reporting on your organisation's spatial data. Highly regarded for its intuitive user interface, flexible configuration options, and strong user community, LocalMaps offers a reliable and proven solution that meets the needs of diverse industries and organisations. It is software that can be deployed on Windows, on-premises or on cloud infrastructure, and can be connected to existing databases (SQL Server, MySQL, and more). LocalMaps fits all your internal and/or public facing Web GIS needs.

This functionality matrix features the vast and diverse capabilities in the new version of LocalMaps (3.1) built using experience builder platform compared to previous version (2.3.2) built using web app-builder. With this, you can identify which widgets, capabilities, and features are part of v3.1 release and what's coming up in the future releases. Here is a link to the demo instance – LocalMaps v3.1 Demo

#	Component	Feature	2.3.2	3.1	Notes
1	Administration - Connection	Data sources	✓	\checkmark	Partially on par with v2. Full parity in v3.2
2	Administration - Configuration	Reporting	✓	\checkmark	Partially on par with v2. Full parity in v3.2
3	Administration - Configuration	Feature query	✓	✓	
4	Administration - Configuration	Search	\checkmark	✓	
5	Administration - Configuration	Social Logins	\checkmark	✓	
6	Administration - Configuration	Security	\checkmark	✓	
7	Administration - Configuration	Print	\checkmark	✓	
8	Administration - Configuration	Viewer	✓	✓	
9	Administration - Configuration	Gallery	✓	✓	
10	Administration - Configuration	Settings	\checkmark	✓	Comes with a fresh design
11	Administration - Info	Logs	✓	✓	Enhanced
12	Administration - Info	Analytics	\checkmark	X	Planned for 3.3
13	Administration - Configuration	Query Parameters	✓	X	Planned for 3.2
14	Administration - Configuration	RAMM	✓	X	Planned for 3.2
15	Administration - Configuration	юТ	✓	X	Planned for 3.2

High Level Comparison

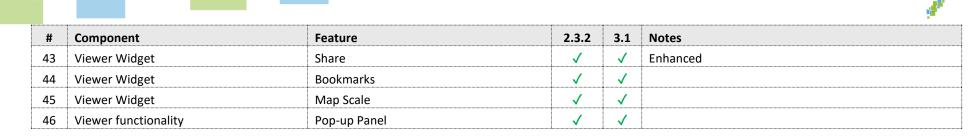
Last revised 2/10/204



#	Component	Feature	2.3.2	3.1	Notes
16	Administration - Connection	Workflow	✓	X	No plans as of now.
17	Gallery	Header	✓	✓	
18	Gallery	Main content space	✓	✓	Comes with a fresh design
19	Gallery	Footer	✓	 Image: A second s	
20	Viewer Widget	About	✓	 Image: A second s	
21	Viewer Widget	Switch Map	✓	✓	
22	Viewer Widget	Draw/Measure	✓	✓	Comes in a user-friendly design
23	Viewer Widget	Basemap	✓	\checkmark	
24	Viewer Widget	Print	✓	✓	
25	Viewer Widget	Search	✓	✓	
26	Viewer Widget	Zoom	✓	✓	
27	Viewer Widget	Home	✓	✓	
28	Viewer Widget	Zoom to point	✓	✓	Enhanced
29	Viewer Widget	Layer List	✓	✓	
30	Viewer Widget	Legend	✓	✓	
31	Viewer Widget	Map Widget	✓	✓	
32	Viewer Widget	Splash Screen	✓	✓	
33	Viewer Widget	Add Data	√	✓	
34	Viewer Widget	Attribute Table	✓	✓	
35	Viewer Widget	Elevation Profile	✓	✓	
36	Viewer Widget	Extent	√	✓	
37	Viewer Widget	My Location	√	✓	
38	Viewer Widget	Popup Panel – Attachments	✓	✓	
39	Viewer Widget	Popup Panel – Feature Queries	✓	✓	
40	Viewer Widget	Generate Report	✓	✓	Enhanced
41	Viewer Widget	Save	√	✓	Enhanced
42	Viewer Widget	Select	✓	v	



LocalMaps 🍹



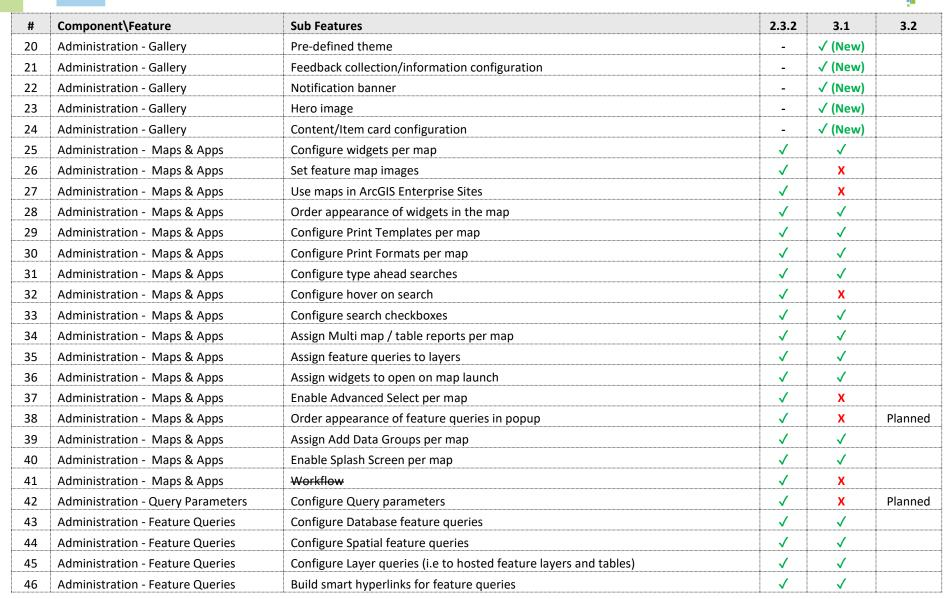
Detailed comparison between v2 and v3

#	Component\Feature	Sub Features	2.3.2	3.1	3.2
1	Administration - Datasources	Admin portal	✓	✓	
2	Administration - Datasources	ArcGIS Online/Portal Authentication	✓	✓	
3	Administration - Datasources	Configure Public ArcGIS Server Datasources	✓	X	Planned
4	Administration - Datasources	Configure Secure ArcGIS Server Datasources	✓	✓	
5	Administration - Datasources	Configure Secure ArcGIS Enterprise Datasources	✓	✓	
6	Administration - Datasources	Configure Public ArcGIS Online Datasources (hosted feature services)	✓	✓	
7	Administration - Datasources	Configure Secure ArcGIS Online Datasources (hosted feature services)	✓	✓	
8	Administration - Datasources	Configure SQL Server database Datasources	✓	\checkmark	
9	Administration - Datasources	Configure MySQL database Datasources	✓	✓	
10	Administration - Datasources	Configure PostGres database Datasources	✓	✓	
11	Administration - Datasources	Configure Oracle database Datasources	✓	\checkmark	
12	Administration - Datasources	Configure Hilltop Server IoT Datasources	✓	X	Planned
13	Administration - Datasources	Configure SOS (Sensor Observation Service) IoT Datasources	✓	X	Planned
14	Administration - Gallery	Configure about text	✓	\checkmark	
15	Administration - Gallery	Set up and order categories (utilises Tags)	✓	\checkmark	
16	Administration - Gallery	Configure Links and Text	\checkmark	\checkmark	
17	Administration - Gallery	Update Style/Theme/Logos	✓	\checkmark	
18	Administration - Gallery	Define viewer logo height	✓	X	Planned
19	Administration - Gallery	Font	✓	\checkmark	

Last revised 2/10/204



LocalMaps 复







Custom admin role configuration



√ (New)

-

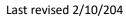
73

Last revised 2/10/204

Administration - Security

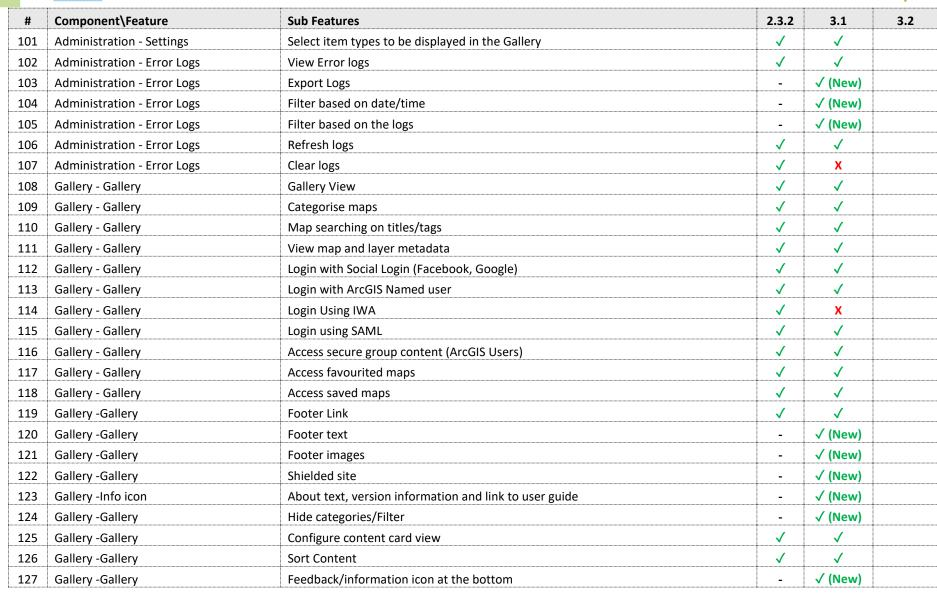


#	Component\Feature	Sub Features	2.3.2	3.1	3.2
74	Administration - Security	Configure Microsoft login	-	√ (New)	
75	Administration - Security	Configure social logins for LocalMaps (Facebook, Google)	\checkmark	\checkmark	
76	Administration - Searches	Configure search sources (Query / Locator)	\checkmark	✓	
77	Administration - Searches	Show results in popup	✓	\checkmark	
78	Administration - Searches	Set default searches	✓	✓	
79	Administration - Searches	Enable search suggestions	\checkmark	✓	
80	Administration - Searches	Define number of search suggestions	\checkmark	\checkmark	
81	Administration - Searches	Enable exact match	✓	X	
82	Administration - Searches	Search against multiple fields within a layer or database	√	X	
83	Administration - Analytics	Configure a custom popup	✓	X	Planned
84	Administration - Analytics	Map views	\checkmark	X	Planned
85	Administration - Analytics	Widget Loads per map	✓	X	Planned
86	Administration - Analytics	Map details	✓	X	Planned
87	Administration - Analytics	User usage	✓	X	Planned
88	Administration - Settings	Load defaults services (Print Task / Geometry service)	√	\checkmark	
89	Administration - Settings	Set LocalMaps Group	✓	\checkmark	
90	Administration - Settings	Set LocalMaps Report Maps Group	✓	\checkmark	
91	Administration - Settings	Set ArcGIS Geometry Service	√	\checkmark	
92	Administration - Settings	Set Default Map Sort	✓	X	
93	Administration - Settings	Set Address Layer (for Mail List Widget)	✓	X	
94	Administration - Settings	Set Basemap Group	✓	\checkmark	
95	Administration - Settings	Set Add Data Group	✓	\checkmark	
96	Administration - Settings	Enable Popup Side panel	✓	\checkmark	
97	Administration - Settings	Enable Splash Screen	✓	\checkmark	
98	Administration - Settings	Set Splash screen confirmation text	✓	\checkmark	
99	Administration - Settings	Set Print Task	✓	\checkmark	
100	Administration - Settings	Set Print Layout	✓	\checkmark	

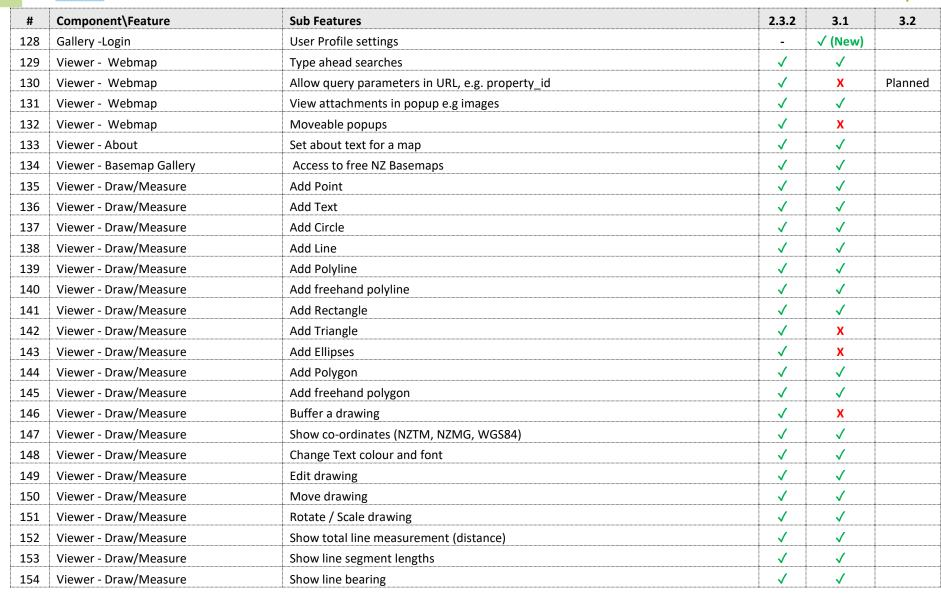


وا يود









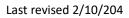









182			2.3.2	3.1	3.2
	Viewer - Add Data	Add data from URL	✓	✓	
183	Viewer - Add Data	Add data from File (GPX, Shapefile, GeoJSON, KML and CSV)	✓	\checkmark	
184	Viewer - Print	Print to PDF, Image etc.	✓	✓	
185	Viewer - Print	Preserve Map Scale/Extent option	✓	✓	
186	Viewer - Print	Include legend	✓	✓	
187	Viewer - Print	Define legend items to include	✓	✓	
188	Viewer - Print	Set DPI	✓	✓	
189	Viewer -Print	Set scale	-	√ (New)	
190	Viewer -Print	Author	-	√ (New)	
191	Viewer -Print	Copyright	-	√ (New)	
192	Viewer -Print	North Arrow	-	√ (New)	
193	Viewer -Print	Map only	-	√ (New)	
194	Viewer - Save	Save Extent	✓	✓	
195	Viewer - Save	Save Graphics	✓	\checkmark	
196	Viewer - Save	Save layer visibility	✓	\checkmark	
197	Viewer - Save	Share saved map	✓	\checkmark	
198	Viewer - Save	Update saved map	✓	✓	
199	Viewer - Save	Make saved map private	✓	✓	
200	Viewer - Save	Log out	✓	X	
201	Viewer - Save	Make saved map public	✓	\checkmark	
202	Viewer - Search	Type-ahead search	✓	\checkmark	
203	Viewer - Search	Search on hover	✓	\checkmark	
204	Viewer - Search	Tick searches on or off	✓	X	
#	Component\Feature	Sub Features	2.3.2	3.1	3.2



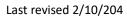


205				L	LocalMaps
205	Viewer - Select	Select by Attribute	✓	✓	
206	Viewer - Select	Select by Feature	✓	✓	
207	Viewer - Select	Select by Polygon	✓	✓	
208	Viewer - Select	Select by Circle	✓	✓	
209	Viewer - Select	Select by Line	✓	✓	
210	Viewer - Select	Select by Rectangle	✓	✓	
211	Viewer - Select	Zoom to selection	\checkmark	✓	
212	Viewer - Select	Pan to selection	\checkmark	\checkmark	
213	Viewer - Select	Export to CSV	\checkmark	✓	
214	Viewer - Select	Export to feature collection	\checkmark	\checkmark	
215	Viewer - Select	Export to GeoJSON	\checkmark	\checkmark	
216	Viewer - Select	Export to Shapefile	\checkmark	X	
217	Viewer - Select	Export to GPX	\checkmark	✓	
218	Viewer - Select	Generate report from selection	✓	X	
219	Viewer - Select	Buffer selection	\checkmark	X	
220	Viewer - Select	Clear Selection	\checkmark	\checkmark	
221	Viewer - Select	Summary statistics	✓	✓	
222	Viewer - Select	Create layer from selection	\checkmark	X	
223	Viewer - Select	Add to selection	✓	X	
224	Viewer - Share	URL Link	✓	✓	
225	Viewer - Share	Facebook	✓	✓	
226	Viewer - Share	Twitter	✓	✓	
227	Viewer - Share	Google+	✓	X	
228	Viewer - Share	Mail	✓	✓	
229	Viewer - Share	Embed app in website	✓	✓	
230	Viewer - Share	Share with current map extent	✓	✓	
#	Component\Feature	Sub Features	2.3.2	3.1	3.2





232	Viewer - Share	Share with defined scale	✓	✓
233	Viewer - Share	Share map and zoom to feature	\checkmark	X
234	Viewer - Share	Share map with marker	✓	X
235	Viewer - Share	Shortcut to copy the embed code button	-	√ (New)
236	Viewer - Share	Shortcut to copy the URL button	-	√ (New)
237	Viewer - Share	Shortcut to share through LinkedIn	-	√ (New)
238	Viewer - Share	Shortcut to Preview the link	-	√ (New)
239	Viewer - Bookmark	Use bookmarks from an ArcGIS Webmap	✓	✓
240	Viewer - Bookmark	Add bookmark to current view	✓	✓
241	Viewer - Switch Web Map	Change to another map	✓	✓
242	Viewer - Switch Web Map	Filter maps	✓	✓
243	Viewer - Switch Web Map	Switch Map reset	✓	X
244	Viewer - Zoom to Point	NZTM	✓	✓
245	Viewer - Zoom to Point	NZMG	✓	✓
246	Viewer - Zoom to Point	WGS84 Decimal Degrees lat-long	✓	✓
247	Viewer - Zoom to Point	WGS84 Degrees Minutes Seconds	✓	✓
248	Viewer - Zoom to Point	Convert co-ordinates	✓	✓
249	Viewer - Zoom to Point	Copy co-ordinates to clipboard	✓	✓
250	Viewer -Zoom to point	WGS84 Degrees Minutes and Seconds	-	√ (New)
251	Viewer - Mail list	Create mailing list based on selection	✓	X
252	Viewer - Mail list	Download as PDF or CSV	✓	X
253	Viewer - Workflow	Run Geocortex Workflows in LocalMaps	✓	X
254	Viewer - Basemap	Switch the appearance style	-	√ (New)
255	Viewer - Attribute table	Search features	-	√ (New)
256	Viewer - Attribute table	Refresh	✓	\checkmark
#	Component\Feature	Sub Features	2.3.2	3.1
257	Viewer - Attribute table	Show/hide columns	✓	✓





259	Viewer - Attribute table	Statistics	-	√ (New)
260	Viewer - Attribute table	Zoom to selection	✓	✓
261	Viewer - Attribute table	Pan to selection	-	√ (New)
262	Viewer - Attribute table	View in Attribute table	-	√ (New)
263	Viewer - Attribute table	Export to CSV	✓	√
264	Viewer - Attribute table	Export to GeoJSON	-	√ (New)
265	Viewer - Attribute table	Export to JSON	-	√ (New)
266	Viewer - Attribute table	Sort field	✓	✓
267	Viewer - Attribute table	Select feature	✓	✓
268	Viewer - Attribute table	Export selection to feature collection	-	√ (New)
269	Viewer - Attribute table	Export selected data to GPX	-	√ (New)
270	Viewer - Attribute table	Export selected data to KMZ	-	√ (New)
271	Viewer - Attribute table	Filter by map extent	✓	X

For any enquiries or clarifications, drop a note to <u>localmaps@eagle.co.nz</u> and we will get in touch with you.



LocalMaps

Last revised 2/10/204