



LocalMaps v2.3.2 and v3.2 Functionality Matrix

Eagle technology's <u>LocalMaps</u> is a powerful web-based solution for organising, viewing, querying, and reporting on your organisation's spatial data. Highly regarded for its intuitive user interface, flexible configuration options, and strong user community, LocalMaps offers a reliable and proven solution that meets the needs of diverse industries and organisations. It is software that can be deployed on Windows, on-premises or on cloud infrastructure, and can be connected to existing databases (SQL Server, MySQL, and more). LocalMaps fits all your internal and/or public facing Web GIS needs.

This functionality matrix features the vast and diverse capabilities in the new version of LocalMaps (3.2) built using experience builder platform compared to previous version (2.3.2) built using web app-builder. With this, you can identify which widgets, capabilities, and features are part of v3.2 release and what's coming up in the future releases. Here is a link to the demo instance – LocalMaps v3.x Demo

High Level Comparison

#	Component	Feature	2.3.2	3.1	3.2	Notes
1	Administration - Connection	Data sources	✓	✓	✓	3.2 is in on par with 2.3.2 features
2	Administration - Configuration	Reporting	✓	✓	✓	3.2 is in on par with 2.3.2 features
3	Administration - Configuration	Feature query	✓	✓	✓	
4	Administration - Configuration	Search	✓	✓	✓	
5	Administration - Configuration	Social Logins	✓	✓	✓	
6	Administration - Configuration	Security	✓	✓	✓	
7	Administration - Configuration	Print	✓	✓	✓	
8	Administration - Configuration	Viewer	✓	✓	✓	
9	Administration - Configuration	Gallery	✓	✓	✓	
10	Administration - Configuration	Settings	✓	✓	✓	
11	Administration - Info	Logs	✓	✓	✓	
12	Administration - Info	Analytics	✓	X	X	Planned for 3.3
13	Administration - Configuration	Query Parameters	✓	✓	✓	
14	Administration - Configuration	RAMM	✓	X	X	Please contact to discuss the alternate solutions.







#	Component	Feature	2.3.2	3.1	3.2	Notes
15	Administration - Configuration	IoT	✓	X	X	
16	Administration - Connection	Workflow	√	Х	Х	Get in touch to discuss your requirements
17	Gallery	Header	✓	✓	✓	
18	Gallery	Main content space	✓	✓	✓	
19	Gallery	Footer	✓	✓	✓	
20	Viewer Widget	About	✓	✓	✓	
21	Viewer Widget	Switch Map	✓	✓	✓	
22	Viewer Widget	Draw/Measure	✓	✓	✓	
23	Viewer Widget	Basemap	✓	✓	✓	
24	Viewer Widget	Print	√	✓	✓	
25	Viewer Widget	Search	✓	✓	✓	
26	Viewer Widget	Zoom	✓	✓	✓	
27	Viewer Widget	Home	✓	✓	✓	
28	Viewer Widget	Zoom to point	✓	✓	✓	
29	Viewer Widget	Layer List	✓	✓	✓	
30	Viewer Widget	Legend	✓	✓	✓	
31	Viewer Widget	Map Widget	✓	✓	✓	
32	Viewer Widget	Splash Screen	√	✓	✓	
33	Viewer Widget	Add Data	√	✓	✓	
34	Viewer Widget	Attribute Table	√	✓	✓	
35	Viewer Widget	Elevation Profile	√	✓	✓	
36	Viewer Widget	Extent	✓	✓	✓	
37	Viewer Widget	My Location	✓	✓	✓	
38	Viewer Widget	Popup Panel – Attachments	√	✓	✓	
39	Viewer Widget	Popup Panel – Feature Queries	✓	✓	✓	
40	Viewer Widget	Generate Report	✓	✓	✓	







#	Component	Feature	2.3.2	3.1	3.2	Notes
41	Viewer Widget	Save	✓	✓	✓	
42	Viewer Widget	Select	✓	✓	✓	
43	Viewer Widget	Share	✓	✓	✓	
44	Viewer Widget	Bookmarks	✓	✓	✓	
45	Viewer Widget	Map Scale	✓	✓	✓	
46	Viewer functionality	Pop-up Panel	✓	✓	✓	
47	Viewer functionality	Compass	X	X	✓	

Detailed comparison between v2.3.2 and v3.2

#	Component\Feature	Sub Features	2.3.2	3.1	3.2	3.3
1	Administration - Datasources	Admin portal	✓	✓	✓	
2	Administration - Datasources	ArcGIS Online/Portal Authentication	✓	✓	✓	
3	Administration - Datasources	Configure Public ArcGIS Server Datasources	✓	X	✓	
4	Administration - Datasources	Configure Secure ArcGIS Server Datasources	✓	✓	✓	
5	Administration - Datasources	Configure Secure ArcGIS Enterprise Datasources	✓	√	✓	
6	Administration - Datasources	Configure Public ArcGIS Online Datasources (hosted feature services)	✓	✓	✓	
7	Administration - Datasources	Configure Secure ArcGIS Online Datasources (hosted feature services)	✓	✓	✓	
8	Administration - Datasources	Configure SQL Server database Datasources	✓	✓	✓	
9	Administration - Datasources	Configure MySQL database Datasources	✓	✓	✓	
10	Administration - Datasources	Configure PostGres database Datasources	✓	✓	✓	
11	Administration - Datasources	Configure Oracle database Datasources	✓	√	X	
12	Administration - Datasources	Configure Hilltop Server IoT Datasources	✓	X	X	
13	Administration - Datasources	Configure SOS (Sensor Observation Service) IoT Datasources	✓	X	✓	
14	Administration - Datasources	Create query using views and store procedures	✓	X	✓	
15	Administration - Gallery	Configure about text	✓	✓	✓	
16	Administration - Gallery	Set up and order categories (utilises Tags)	✓	✓	✓	







#	Component\Feature	Sub Features	2.3.2	3.1	3.2	3.3
17	Administration - Gallery	Configure Links and Text	✓	✓	✓	
18	Administration - Gallery	Update Style/Theme/Logos	✓	✓	✓	
19	Administration - Gallery	Define viewer logo height	✓	X	X	
20	Administration - Gallery	Font	✓	✓	✓	
21	Administration - Gallery	Pre-defined theme	-	√ (New)	✓	
22	Administration - Gallery	Feedback collection/information configuration	-	√ (New)	✓	
23	Administration - Gallery	Notification banner	-	√ (New)	✓	
24	Administration - Gallery	Hero image	-	√ (New)	√	
25	Administration - Gallery	Content/Item card configuration	-	√ (New)	✓	
26	Administration - Maps & Apps	Configure widgets per map	✓	√	✓	
27	Administration - Maps & Apps	Set feature map images	✓	X	X	
28	Administration - Maps & Apps	Use maps in ArcGIS Enterprise Sites	✓	X	X	
29	Administration - Maps & Apps	Order appearance of widgets in the map	✓	✓	✓	
30	Administration - Maps & Apps	Configure Print Templates per map	√	✓	✓	
31	Administration - Maps & Apps	Configure Print Formats per map	✓	✓	✓	
32	Administration - Maps & Apps	Configure type ahead searches	✓	√	✓	
33	Administration - Maps & Apps	Configure hover on search	✓	X	X	
34	Administration - Maps & Apps	Configure search checkboxes	✓	✓	√	
35	Administration - Maps & Apps	Assign Multi map / table reports per map	✓	✓	✓	
36	Administration - Maps & Apps	Assign feature queries to layers	✓	✓	✓	
37	Administration - Maps & Apps	Assign widgets to open on map launch	✓	✓	✓	
38	Administration - Maps & Apps	Enable Advanced Select per map	√	X	X	
39	Administration - Maps & Apps	Order appearance of feature queries in popup	✓	X	✓	
40	Administration - Maps & Apps	Assign Add Data Groups per map	✓	√	✓	
41	Administration - Maps & Apps	Enable Splash Screen per map	√	✓	√	
42	Administration - Maps & Apps	Workflow	✓	X	X	
43	Administration - Query Parameters	Configure Query parameters	✓	√	✓	








#	Component\Feature	Sub Features	2.3.2	3.1	3.2	3.3
44	Administration - Feature Queries	Configure Database feature queries	✓	✓	✓	
45	Administration - Feature Queries	Configure Spatial feature queries	✓	✓	✓	
46	Administration - Feature Queries	Configure Layer queries (i.e to hosted feature layers and tables)	✓	✓	✓	
47	Administration - Feature Queries	Build smart hyperlinks for feature queries	✓	✓	✓	
48	Administration - Query Parameters	Create and manage query parameters	✓	X	✓	
49	Administration - Query Parameters	Enable/disable query parameters	X	X	√ (New)	
50	Administration - RAMM	Register a RAMM Service	✓	X	X	
51	Administration - RAMM	Configure RAMM Hosted Feature Layer	✓	X	X	
52	Administration - RAMM	Define Sync Interval	✓	X	X	
53	Administration - IoT Layers (Hilltop)	Create IoT Layers from hilltop sites (creates an ArcGIS Hosted feature layer)	✓	X	X	
54	Administration - IoT Layers (Hilltop)	Create IoT Layers from SOS sites (creates an ArcGIS Hosted feature layer)	✓	X	X	
55	Administration - IoT Layers (Hilltop)	Add sites to IoT Layers	✓	X	X	
56	Administration - IoT Layers (Hilltop)	Create or import limits for site symbology	✓	X	X	
57	Administration - Reporting	Upload and configure reporting templates	✓	X	✓	
58	Administration - Reporting	Configure report fonts	✓	✓	✓	
59	Administration - Reporting	Configure report queries	✓	✓	✓	
60	Administration - Reporting	Add multiple maps, tables, and text elements to a report template	✓	✓	✓	
61	Administration - Reporting	Format reports tables and text	✓	✓	✓	
62	Administration - Reporting	Support for vector basemaps	✓	X	X	
63	Administration - Reporting	Create conditional text elements	✓	X	✓	
64	Administration - Reporting	Create conditional reports	✓	X	✓	
65	Administration - Reporting	Include XY's in a report	✓	X	✓	
66	Administration - Reporting	Generate reports as Word document	✓	✓	✓	
67	Administration - Reporting	Generate reports as a PDF document	✓	✓	✓	
68	Administration - Reporting	Include dates, page numbers in the report	X	X	✓	
69	Administration - Reporting	Generate reports based on a buffered area	✓	X	X	
70	Administration - Report	Layout service	-	√ (New)	✓	







#	Component\Feature	Sub Features	2.3.2	3.1	3.2	3.3
71	Administration - Report	Print service	-	√ (New)	✓	
72	Administration - Report	Webhooks	-	X	X	
73	Administration - Report	Generated report expiration time	-	√ (New)	✓	
74	Administration - Report	Dynamic file naming through field names	-	√ (New)	✓	
75	Administration - Viewer	Custom elevation service	-	√ (New)	✓	
76	Administration - Security	Require authentication to view the content	✓	✓	✓	
77	Administration - Security	Custom admin role configuration	-	√ (New)	✓	
78	Administration - Security	Configure Microsoft login	-	√ (New)	✓	
79	Administration - Security	Configure social logins for LocalMaps (Facebook, Google)	✓	✓	✓	
80	Administration - Searches	Configure search sources (Query / Locator)	✓	✓	✓	
81	Administration - Searches	Show results in popup	✓	✓	✓	
82	Administration - Searches	Set default searches	✓	✓	✓	
83	Administration - Searches	Enable search suggestions	✓	✓	✓	
84	Administration - Searches	Define number of search suggestions	✓	✓	✓	
85	Administration - Searches	Enable exact match	✓	X	X	
86	Administration - Searches	Search against multiple fields within a layer or database	✓	X	X	
87	Administration - Analytics	Configure a custom popup	✓	X	X	
88	Administration - Analytics	Map views	✓	X	X	
89	Administration - Analytics	Widget Loads per map	✓	X	X	
90	Administration - Analytics	Map details	✓	X	X	
91	Administration - Analytics	User usage	✓	X	X	
92	Administration - Settings	Load defaults services (Print Task / Geometry service)	✓	✓	✓	
93	Administration - Settings	Set LocalMaps Group	✓	✓	✓	
94	Administration - Settings	Set LocalMaps Report Maps Group	✓	✓	✓	
95	Administration - Settings	Set ArcGIS Geometry Service	✓	✓	✓	
96	Administration - Settings	Set Default Map Sort	✓	X	X	
97	Administration - Settings	Set Address Layer (for Mail List Widget)	✓	X	X	
k						







#	Component\Feature	Sub Features	2.3.2	3.1	3.2	3.3
98	Administration - Settings	Set Basemap Group	✓	✓	✓	
99	Administration - Settings	Set Add Data Group	✓	✓	✓	
100	Administration - Settings	Enable Popup Side panel	✓	✓	✓	
101	Administration - Settings	Enable Splash Screen	✓	✓	✓	
102	Administration - Settings	Set Splash screen confirmation text	✓	✓	✓	
103	Administration - Settings	Set Print Task	✓	✓	✓	
104	Administration - Settings	Set Print Layout	✓	✓	✓	
105	Administration - Viewer settings	Configure feature selection color and fill	X	X	✓	
106	Administration - Settings	Select item types to be displayed in the Gallery	✓	✓	✓	
107	Administration - Error Logs	View Error logs	✓	✓	✓	
108	Administration - Error Logs	Export Logs	-	√ (New)	✓	
109	Administration - Error Logs	Filter based on date/time	-	√ (New)	✓	
110	Administration - Error Logs	Filter based on the logs	-	√ (New)	✓	
111	Administration - Error Logs	Refresh logs	✓	✓	✓	
112	Administration - Error Logs	Clear logs	✓	X	X	
113	Gallery - Gallery	Gallery View	✓	✓	✓	
114	Gallery - Gallery	Categorise maps	✓	✓	✓	
115	Gallery - Gallery	Map searching on titles/tags	✓	✓	✓	
116	Gallery - Gallery	View map and layer metadata	✓	✓	✓	
117	Gallery - Gallery	Login with Social Login (Facebook, Google)	✓	✓	✓	
118	Gallery - Gallery	Login with ArcGIS Named user	✓	✓	✓	
119	Gallery - Gallery	Login Using IWA	✓	X	X	
120	Gallery - Gallery	Login using SAML	✓	✓	✓	
121	Gallery - Gallery	Access secure group content (ArcGIS Users)	✓	✓	✓	
122	Gallery - Gallery	Access favourited maps	✓	✓	✓	
123	Gallery - Gallery	Access saved maps	✓	✓	✓	
124	Gallery -Gallery	Footer Link	✓	✓	√	








#	Component\Feature	Sub Features	2.3.2	3.1	3.2	3.3
125	Gallery -Gallery	Footer text	-	√ (New)	✓	
126	Gallery -Gallery	Footer images	-	√ (New)	✓	
127	Gallery -Gallery	Shielded site	-	√ (New)	✓	
128	Gallery -Info icon	About text, version information and link to user guide	-	√ (New)	✓	
129	Gallery -Gallery	Hide categories/Filter	-	√ (New)	✓	
130	Gallery -Gallery	Configure content card view	✓	✓	✓	
131	Gallery -Gallery	Sort Content	✓	✓	✓	
132	Gallery -Gallery	Feedback/information icon at the bottom	-	√ (New)	✓	
133	Gallery -Login	User Profile settings	-	√ (New)	✓	
134	Viewer - Webmap	Type ahead searches	✓	✓	✓	
135	Viewer - Webmap	Allow query parameters in URL, e.g. property_id	✓	✓	✓	
136	Viewer - Webmap	View attachments in popup e.g images	✓	✓	✓	
137	Viewer - Webmap	Moveable popups	✓	X	X	
138	Viewer - About	Set about text for a map	✓	✓	✓	
139	Viewer - Basemap Gallery	Access to free NZ Basemaps	✓	✓	✓	
140	Viewer - Draw/Measure	Add Point	✓	✓	✓	
141	Viewer - Draw/Measure	Add Text	✓	✓	✓	
142	Viewer - Draw/Measure	Add Circle	✓	✓	✓	
143	Viewer - Draw/Measure	Add Line	✓	✓	✓	
144	Viewer - Draw/Measure	Add Polyline	✓	✓	✓	
145	Viewer - Draw/Measure	Add freehand polyline	✓	✓	✓	
146	Viewer - Draw/Measure	Add Rectangle	✓	✓	✓	
147	Viewer - Draw/Measure	Add Triangle	✓	X	X	
148	Viewer - Draw/Measure	Add Ellipses	✓	X	X	
149	Viewer - Draw/Measure	Add Polygon	✓	✓	✓	
150	Viewer - Draw/Measure	Add freehand polygon	✓	✓	✓	
151	Viewer - Draw/Measure	Buffer a drawing	✓	X	X	Planned








#	Component\Feature	Sub Features	2.3.2	3.1	3.2	3.3
152	Viewer - Draw/Measure	Show co-ordinates (NZTM, NZMG, WGS84)	✓	✓	✓	
153	Viewer - Draw/Measure	Change Text colour and font	✓	✓	✓	
154	Viewer - Draw/Measure	Edit drawing	✓	✓	✓	
155	Viewer - Draw/Measure	Move drawing	✓	✓	✓	
156	Viewer - Draw/Measure	Rotate / Scale drawing	✓	✓	✓	
157	Viewer - Draw/Measure	Show total line measurement (distance)	✓	✓	✓	
158	Viewer - Draw/Measure	Show line segment lengths	✓	✓	✓	
159	Viewer - Draw/Measure	Show line bearing	✓	✓	✓	
160	Viewer - Draw/Measure	Set fixed line length	✓	✓	✓	
161	Viewer - Draw/Measure	Set distance units	✓	✓	✓	
162	Viewer - Draw/Measure	Show polygon measurement (Area, perimeter)	✓	✓	✓	
163	Viewer - Draw/Measure	Show polygon segment lengths	✓	✓	✓	
164	Viewer - Draw/Measure	Set area units	✓	✓	✓	
165	Viewer - Draw/Measure	Export drawing (GeoJSON)	✓	✓	✓	
166	Viewer - Draw/Measure	Export drawing (GPX)	✓	✓	✓	
167	Viewer - Draw/Measure	Export drawing (KMZ)	✓	✓	✓	
168	Viewer - Elevation	Drawn Line to generate profile	✓	✓	✓	
169	Viewer - Elevation	Use Line feature to generate profile	✓	✓	✓	
170	Viewer - Popups	Generate Report	✓	✓	✓	
171	Viewer - Popups	Report status	-	√ (New)	✓	
172	Viewer - Popups	Add Marker	✓	X	X	
173	Viewer - Popups	View in Attribute table	✓	✓	✓	
174	Viewer - Popups	Pan to feature	✓	X	X	
175	Viewer - Popups	View Related records	✓	X	X	
176	Viewer - Popups	View feature queries	✓	√	✓	
177	Viewer - Popups	View attachments e.g Images	✓	√	✓	
178	Viewer - Legend	Legend	✓	√	✓	








#	Component\Feature	Sub Features	2.3.2	3.1	3.2	3.3
179	Viewer - Layers	Control Visibility	✓	✓	✓	
180	Viewer - Layers	Control Transparency	✓	✓	✓	
181	Viewer - Layers	Filter layer List	✓	✓	✓	
182	Viewer - Layers	Disable pop-ups	✓	X	✓	
183	Viewer - Layers	Layer search	✓	X	✓	
184	Viewer - Layers	View Layer metadata	✓	✓	✓	
185	Viewer - Layer list	Filter features through Pop-up	-	√ (New)	✓	
186	Viewer - Layer list	Export features through pop-up	-	√ (New)	✓	
187	Viewer - Layer list	Statistics	-	√ (New)	✓	
188	Viewer - Add Data	Add data from ArcGIS Online Group	✓	✓	✓	
189	Viewer - Add Data	Add data from URL	✓	✓	✓	
190	Viewer - Add Data	Add data from File (GPX, Shapefile, GeoJSON, KML and CSV)	✓	✓	✓	
191	Viewer - Print	Print to PDF, Image etc.	✓	✓	✓	
192	Viewer - Print	Preserve Map Scale/Extent option	✓	✓	✓	
193	Viewer - Print	Include legend	✓	✓	✓	
194	Viewer - Print	Define legend items to include	✓	✓	✓	
195	Viewer - Print	Set DPI	✓	✓	✓	
196	Viewer -Print	Set scale	-	√ (New)	✓	
197	Viewer -Print	Author	-	√ (New)	√	
198	Viewer -Print	Copyright	-	√ (New)	✓	
199	Viewer -Print	North Arrow	-	√ (New)	X	
200	Viewer -Print	Grey fill will highlight print area	✓	X	✓	
201	Viewer -Print	Map only	-	√ (New)	✓	
202	Viewer - Save	Save Extent	✓	✓	✓	
203	Viewer - Save	Save Graphics	✓	✓	✓	
204	Viewer - Save	Save layer visibility	√	✓	✓	
205	Viewer - Save	Share saved map	✓	✓	✓	








#	Component\Feature	Sub Features	2.3.2	3.1	3.2	3.3
206	Viewer - Save	Update saved map	✓	✓	✓	
207	Viewer - Save	Make saved map private	✓	✓	✓	
208	Viewer - Save	Log out	✓	X	X	
209	Viewer - Save	Make saved map public	✓	✓	✓	
210	Viewer - Search	Type-ahead search	✓	✓	✓	
211	Viewer - Search	Search on hover	✓	✓	✓	
212	Viewer - Search	Tick searches on or off	✓	X	✓	
213	Viewer - Select	Select by Attribute	✓	✓	X	
214	Viewer - Select	Select by Feature	✓	√	✓	
215	Viewer - Select	Select by Polygon	✓	✓	✓	
216	Viewer - Select	Select by Circle	✓	√	✓	
217	Viewer - Select	Select by Line	✓	✓	✓	
218	Viewer - Select	Select by Rectangle	✓	✓	✓	
219	Viewer - Select	Zoom to selection	✓	✓	✓	
220	Viewer - Select	Pan to selection	✓	√	✓	
221	Viewer - Select	Export to CSV	✓	✓	✓	
222	Viewer - Select	Export to feature collection	✓	✓	✓	
223	Viewer - Select	Export to GeoJSON	✓	✓	✓	
224	Viewer - Select	Export to Shapefile	✓	X	X	
225	Viewer - Select	Export to GPX	✓	✓	✓	
226	Viewer - Select	Generate report from selection	✓	X	X	
227	Viewer - Select	Buffer selection	✓	X	X	
228	Viewer - Select	Clear Selection	✓	✓	✓	
229	Viewer - Select	Summary statistics	✓	✓	✓	
230	Viewer - Select	Create layer from selection	✓	X	X	
231	Viewer - Select	Add to selection	✓	X	X	
232	Viewer - Share	URL Link	✓	✓	✓	







#	Component\Feature	Sub Features	2.3.2	3.1	3.2	3.3
233	Viewer - Share	Facebook	✓	✓	✓	
234	Viewer - Share	Twitter	✓	✓	✓	
235	Viewer - Share	Google+	✓	X	X	
236	Viewer - Share	Mail	✓	✓	✓	
237	Viewer - Share	Embed app in website	✓	✓	✓	
238	Viewer - Share	Share with current map extent	✓	✓	✓	
239	Viewer - Share	Share with defined zoom level	✓	✓	✓	
240	Viewer - Share	Share with defined scale	✓	✓	✓	
241	Viewer - Share	Share map and zoom to feature	✓	X	X	
242	Viewer - Share	Share map with marker	✓	X	X	
243	Viewer - Share	Shortcut to copy the embed code button	-	√ (New)	✓	
244	Viewer - Share	Shortcut to copy the URL button	-	√ (New)	✓	
245	Viewer - Share	Shortcut to share through LinkedIn	-	√ (New)	✓	
246	Viewer - Share	Shortcut to Preview the link	-	√ (New)	✓	
247	Viewer - Bookmark	Use bookmarks from an ArcGIS Webmap	✓	✓	✓	
248	Viewer - Bookmark	Add bookmark to current view	✓	✓	✓	
249	Viewer - Switch Web Map	Change to another map	✓	✓	✓	
250	Viewer - Switch Web Map	Filter maps	✓	✓	✓	
251	Viewer - Switch Web Map	Switch Map reset	✓	X	X	
252	Viewer - Zoom to Point	NZTM	✓	✓	✓	
253	Viewer - Zoom to Point	NZMG	✓	✓	✓	
254	Viewer - Zoom to Point	WGS84 Decimal Degrees lat-long	✓	✓	✓	
255	Viewer - Zoom to Point	WGS84 Degrees Minutes Seconds	✓	✓	✓	
256	Viewer - Zoom to Point	Convert co-ordinates	✓	✓	✓	
257	Viewer - Zoom to Point	Copy co-ordinates to clipboard	✓	✓	✓	
258	Viewer -Zoom to point	WGS84 Degrees Minutes and Seconds	-	√ (New)	✓	
259	Viewer - Mail list	Create mailing list based on selection	✓	X	X	







#	Component\Feature	Sub Features	2.3.2	3.1	3.2	3.3
260	Viewer - Mail list	Download as PDF or CSV	✓	X	X	
261	Viewer - Workflow	Run Geocortex Workflows in LocalMaps	✓	X	X	
262	Viewer - Basemap	Switch the appearance style	-	√ (New)	✓	
263	Viewer - Attribute table	Search features	-	√ (New)	✓	
264	Viewer - Attribute table	Refresh	✓	✓	✓	
265	Viewer - Attribute table	Show/hide columns	✓	✓	✓	
266	Viewer - Attribute table	Filter data	✓	✓	✓	
267	Viewer - Attribute table	Statistics	-	√ (New)	✓	
268	Viewer - Attribute table	Zoom to selection	✓	✓	✓	
269	Viewer - Attribute table	Pan to selection	-	√ (New)	✓	
270	Viewer - Attribute table	View in Attribute table	-	√ (New)	✓	
271	Viewer - Attribute table	Export to CSV	✓	✓	✓	
272	Viewer - Attribute table	Export to GeoJSON	-	√ (New)	✓	
273	Viewer - Attribute table	Export to JSON	-	√ (New)	✓	
274	Viewer - Attribute table	Sort field	✓	✓	✓	
275	Viewer - Attribute table	Select feature	✓	✓	✓	
276	Viewer - Attribute table	Export selection to feature collection	-	√ (New)	✓	
277	Viewer - Attribute table	Export selected data to GPX	-	√ (New)	✓	
278	Viewer - Attribute table	Export selected data to KMZ	-	√ (New)	✓	
279	Viewer - Attribute table	Filter by map extent	✓	X	✓	
280	Administration - Settings	v2 to v3 Migration assistant		√ (New)	✓	
281	Viewer - Compass widget	Re-orient the map to North side			√ (New)	

For any enquiries or clarifications, please get in touch through localmaps@eagle.co.nz.

